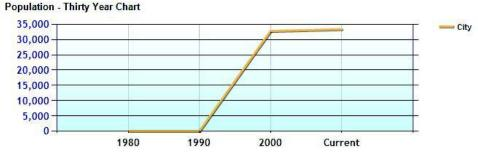
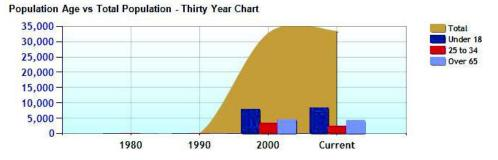
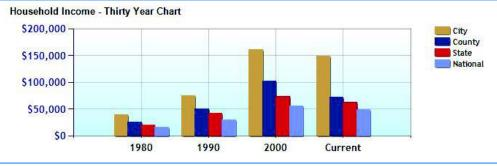
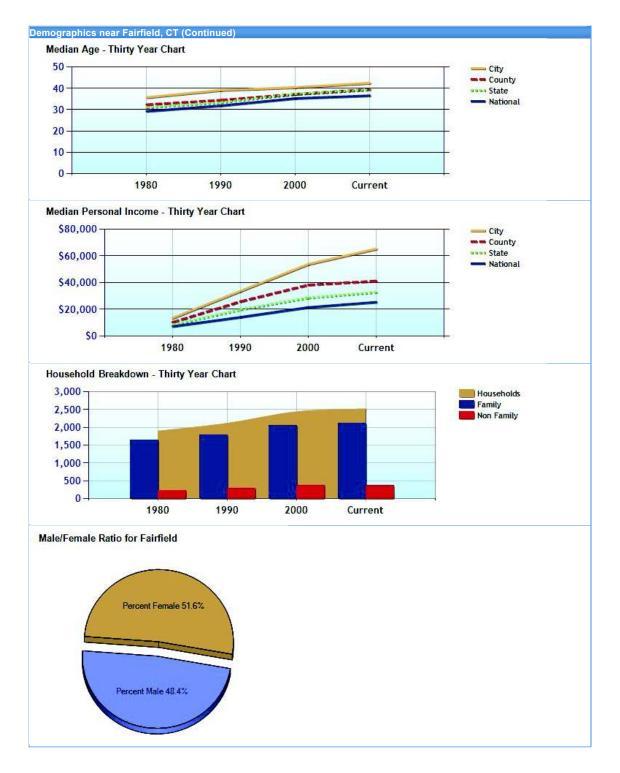


	City	County	State	National
Neighborhood Type				
Population	60,269	900,579	3,521,669	307,829,557
Population Density	1,639.9	1,430.4	724.9	86.8
Percent Male	48.4%	48.9%	48.8%	49.3%
Percent Female	51.6%	51.1%	51.2%	50.7%
Median Age	40.5	39.8	39.4	36.6
People per Household	2.7	2.7	2.5	2.6
Median Household Income	\$128,217	\$84,128	\$68,320	\$52,954
Average Income per Capita	\$57,742	\$45,497	\$35,693	\$27,067

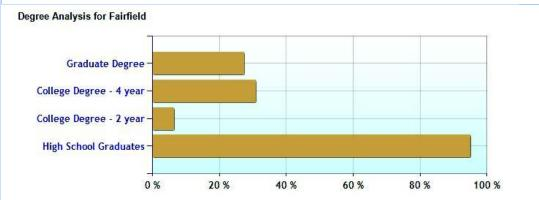




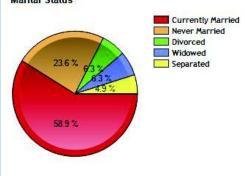


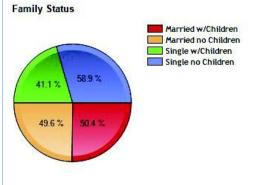


	City	County	State	National
High School Graduates	94.8%	88.2%	88.5%	84.7%
College Degree - 2 year	6.4%	6.4%	7.4%	7.5%
College Degree - 4 year	30.8%	24.6%	20.1%	17.4%
Graduate Degree	27.3%	19.1%	15.1%	10.1%
Expenditures per Student	\$8,545	\$8,919	\$8,058	\$5,678
Students per Teacher	13.9	15.0	14.5	14.9
Students per Librarian	238	377	375	803
Students per Guidance Counselor	618	432	406	513

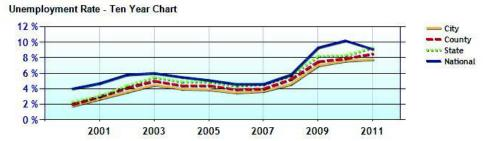


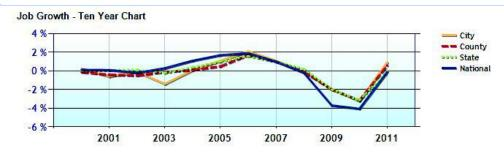
	City	County	State	National
Currently Married	58.9%	51.1%	48.4%	47.2%
Never Married	23.6%	29.5%	31.5%	31.0%
Divorced	6.3%	8.4%	9.9%	10.6%
	6.3%	6.3%	6.5%	6.3%
Separated	4.9%	4.7%	3.8%	5.0%
Married w/Children	50.4%	49.7%	44.5%	43.0%
Married no Children	49.6%	50.3%	55.5%	57.0%
Single w/Children	41.1%	50.5%	54.8%	56.4%
Single no Children	58.9%	49.5%	45.2%	43.6%
larital Status	Fam	ily Status		
Curre	ntly Married		Marrie	d w/Children

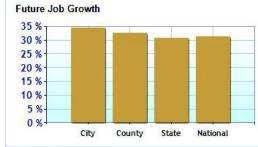


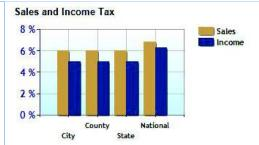


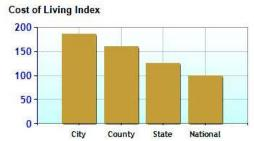
	City	County	State	National
Unemployment Rate	7.3%	8.5%	9.3%	9.1%
Recent Job Growth	0.9%	0.6%	0.0%	-0.1%
Future Job Growth	34.5%	32.7%	30.7%	31.3%
Sales Tax	6.0%	6.0%	6.0%	6.8%
Income Tax	5.0%	5.0%	5.0%	6.3%
Cost of Living Index	185.8	160.2	125.3	100.0



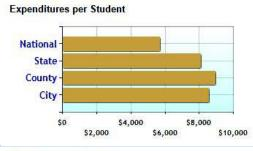


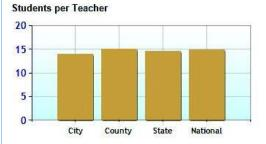


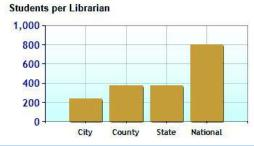




ıcation near Fairfield, CT				
	City	County	State	National
High School Graduates	94.8%	88.2%	88.5%	84.7%
Dollege Degree - 2 year	6.4%	6.4%	7.4%	7.5%
College Degree - 4 year	30.8%	24.6%	20.1%	17.4%
3 Graduate Degree	27.3%	19.1%	15.1%	10.1%
Expenditures per Student	\$8,545	\$8,919	\$8,058	\$5,678
3 Students per Teacher	13.9	15.0	14.5	14.9
3 Students per Librarian	238	377	375	803
3 Students per Guidance Counselor	618	432	406	513







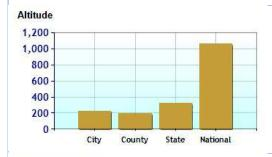


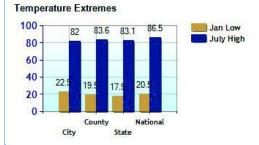
High Schools near Fairfield, CT				4
School	Grades	Students	P/T Ratio	Zipcode
Fairfield Ludlowe High School	09-12	1392	12.5	06824
Fairfield Warde High School	09-12	1273	12.2	06825
(* = alternative school)				

Colleges near Fairfield, CT			_
School	Tuition	URL	Zip
Fairfield University	\$28415	www.fairfield.edu	06824
Sacred Heart University	\$21990	www.sacredheart.edu	06825

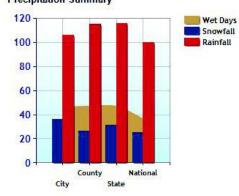
The data included herein is a compilation of many disparate datasets obtained from various sources. Click here for a complete list of data sources. We use our best efforts to present the most accurate and up-to-date information, but we are not responsible for the results of any defects that may be found to exist, or any lost profits or other consequential damages that may result from such defects. You should not assume that this content is error-free or that it will be suitable for the particular purpose that you have in mind when using it. The owner and operator of the website that displays this data makes no warranty or representation of any kind with respect to the completeness or accuracy of the information included herein.

limate near Fairfield, CT				
	City	County	State	National
Altitude	223	199	319	1,060
Rainfall (inches annually)	46.0	47.1	46.9	36.5
Snowfall (inches annually)	35.9	26.4	31.2	25.0
January Avg. Low Temp	22.9	19.5	17.9	20.5
July Avg. High Temp	82.0	83.6	83.1	86.5
Days of Precipitation Annually	106	115	116	100
Days Mostly Sunny Annually	185	175	194	205
Comfort Index (during hot weather)	45	45	51	44

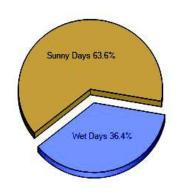








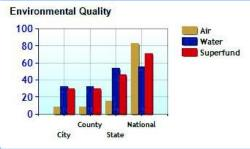


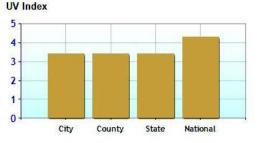


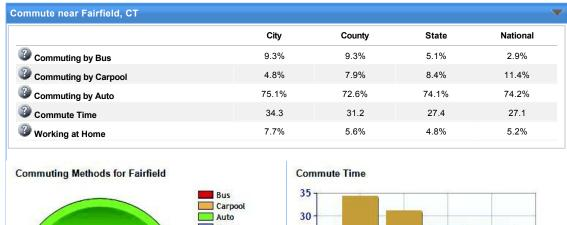
Comfort Index (during hot weather)

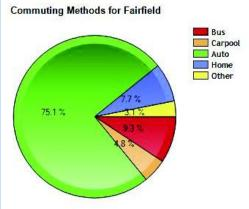


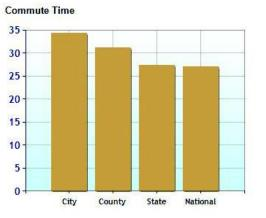
	City	County	State	National
Air Quality	8	8	15	83
Watershed Quality	32	32	54	55
Physicians per Capita	301.6	301.6	278.0	220.5
Health Cost Index	111.3	111.7	108.4	100.0
Superfund Site Index	30	30	46	71
UV Index	3.4	3.4	3.4	4.3











alth near Fairfield, CT				
	City	County	State	National
Air Quality	8	8	15	83
Watershed Quality	32	32	54	55
Physicians per Capita	301.6	301.6	278.0	220.5
Health Cost Index	111.3	111.7	108.4	100.0
Superfund Site Index	30	30	46	71
UV Index	3.4	3.4	3.4	4.3

